Community LOOW Project

4th Dlic Mee

Public Meeting 30 January 2008 Dunleavy Hall, Niagara University

Community LOOW Project Public Meeting #4

1/30/08 7:00 PM to 8:30 PM Dunleavy Hall , Niagara University

Meeting called by: Scott King, Project Coordinator

Agenda topics

5 minutesWelcome10Project Update

30 - 45 Community LOOW GIS Mapping system

Questions & Discussion


Dan Stapleton Scott King Greg Coniglio Scott King

Agenda

15

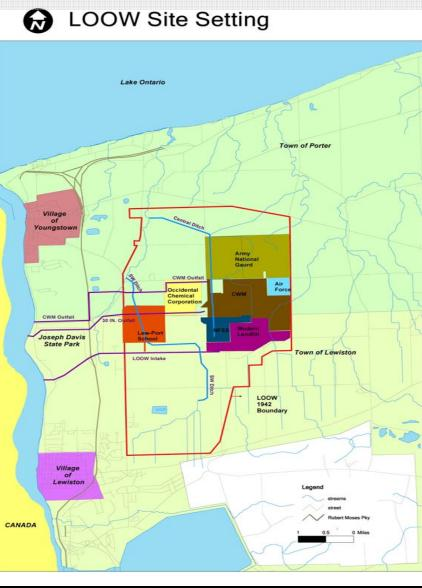
What is the LOOW?


- Lake Ontario Ordnance Works
- Dates from World War II
- 7,500 acres acquired in 1942
- Subsequent Dept. of Energy and Defense activities
- Now, private and government ownership
- "Developed" and "Undeveloped" portions



Lectation of Lake Ontario Ordnance Works







3 Main Parts to Community LOOW Project

- Identify and compile relevant past LOOW historic activity, investigations and clean-ups into one GIS database
- 2. "Gap Analysis" of LOOW work
- 3. Identify issues and recommend solutions to accountable agencies

Community LOOW Project Funding

Funding Source	<u>Amount</u>
Congresswoman Slaughter	\$ 100,000
Community Foundation for Greater Buffalo	30,000
WNY State Assembly & Senate Delegation	25,000
Univ. at Buffalo Env. & Society Institute (in kind)	15,000
Sen. George Maziarz	10,000
Town of Porter	8,000
Assemblywoman Francine DelMonte	5,000
Niagara County	4,000
Town of Lewiston	4,000

What have we been doing?

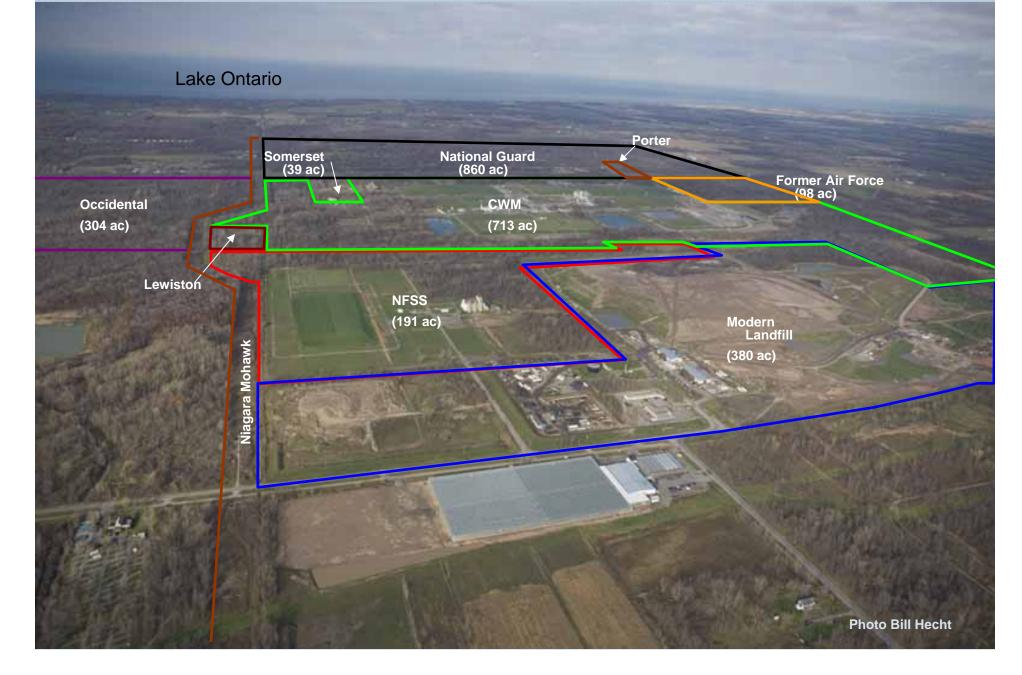
- Looking for information
 - Site knowledge
 - Investigation records
 - Applicable for GIS
- Deciding what's relevant
- Website <u>www.niagaracounty.com/health</u>
- Contracting for some reviews
- Getting GIS up and going

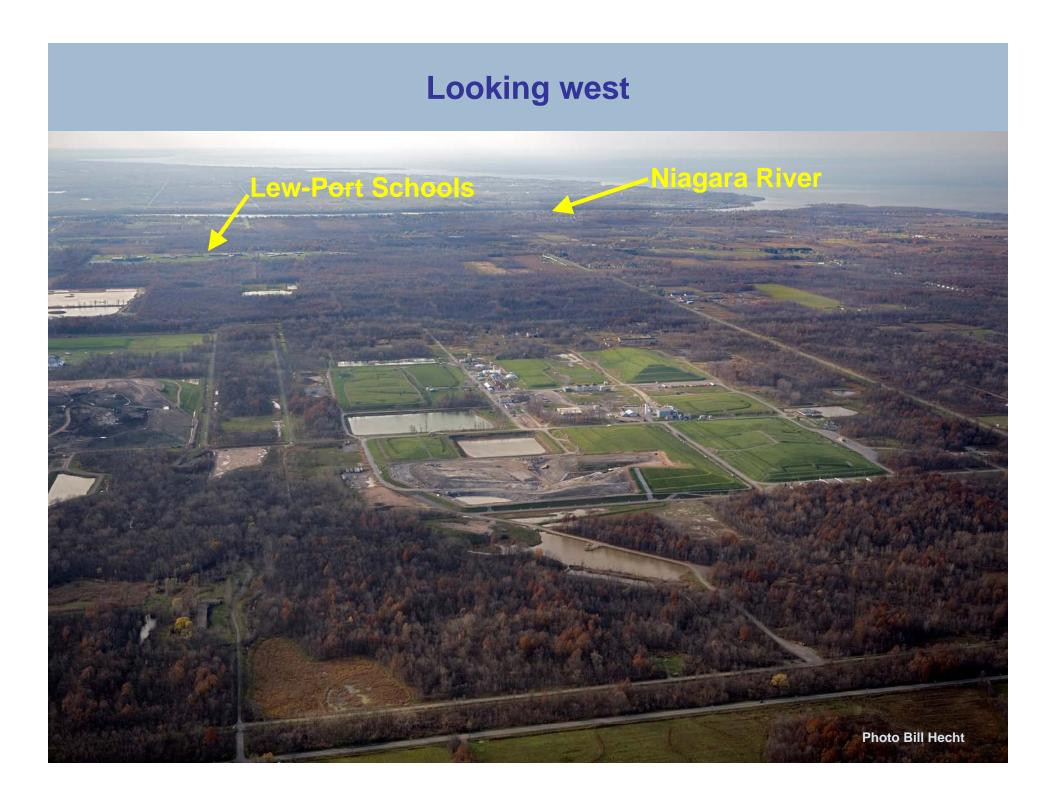
For more Information

www.niagaracounty.com/health

Jim Devald 716-739-7444 james.devald@niagaracounty.com Scott King 716-913-8950 scott@kinggroundwater.com

View looking North 2005





Niagara Falls Storage Site ("NFSS")

